



Complex "Villa Filicaia and Farm house" Municipality of Prato







Map of Tuscany with location of Prato

MAIN DISTANCES:

Rome 300 km Milan 300 Km Pisa 80 km Siena 50 Km **AIRPORT DISTANCES:**

Florence 10 Km Pisa 80 km Bologna 90 Km

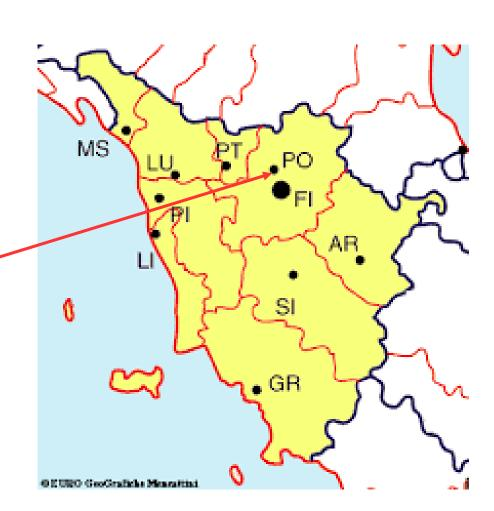
MAIN MOTORWAYS:

A11 Prato ovest 5 Km A11 Prato est 10 km MAIN STATION:

Prato Central 5 Km Prato Porta al Serraglio 6

Kn










THE REGION'S MAIN ATTRACTIONS







LOCATION









VILLA FILICAIA COMPLEX







GENERAL DESCRIPTION OF INVESTMENT OPPORTUNITIES IN PRATO

MAIN FEATURES:

- PROPERTY: ASL Toscana Centro (Ex ASL 4 PRATO)
- PROPERTY: intended for sale by public auction
- BUILDING: good condition
- MAIN BUILDING TOTAL GROSS AREA: 2,550 sqm
- FARM HOUSE CADASTRAL AREA: 595 sqm
- APPURTENANT UNCOVERED AREA: 3,941 sqm
- INTENDED USE: Hospital and health services
- PROPOSED INTENDED USE: Commercial, Executive and Tourist hospitality
- COMPLEX bound by the Ministry of Cultural Heritage and Activities
- AREA subject to landscape protection as per Italian Ministerial Decree 108/1958





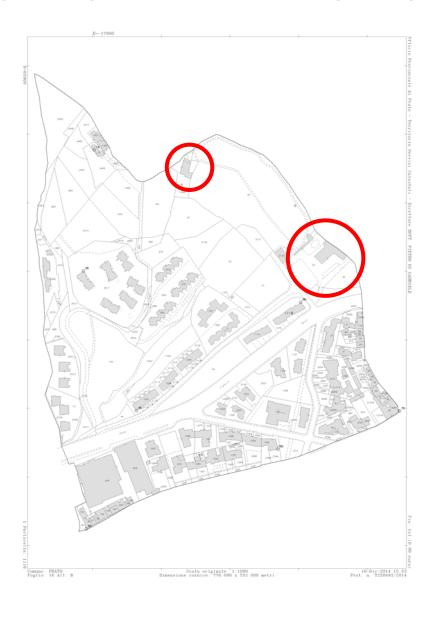








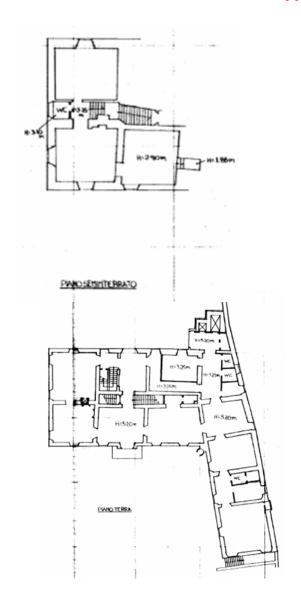
CADASTRAL IDENTIFICATION

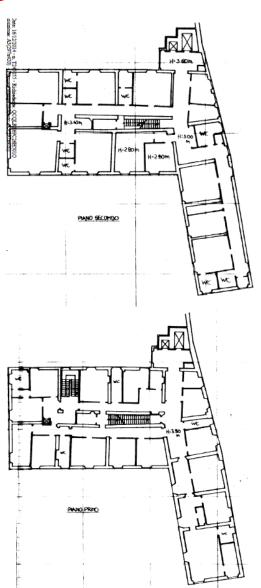






PLANIMETRIC REPRESENTATION MAIN BUILDING

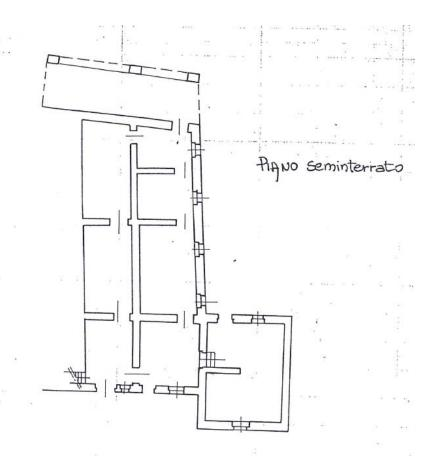


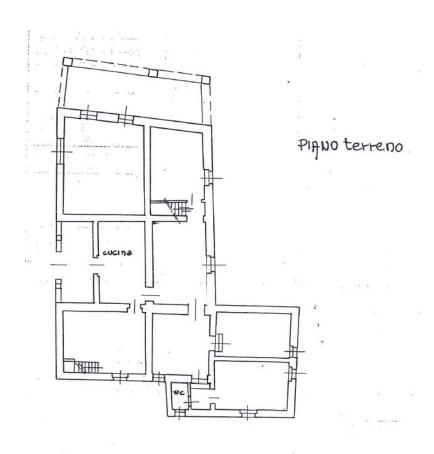






PLANIMETRIC REPRESENTATION FARMHOUSE









SUMMARY DESCRIPTION

VILLA FILICAIA AND FARMHOUSE VIA F.LLI CERVI, 40 – FRAZ. S. LUCIA, PRATO

- The villa, an ancient building dated 1500's, is located in a valuable area of Prato, via F.Ili Cervi, 40 S. Lucia village, at the foot of the Prato hills. The villa is located in a dominant position in the district.
- It is an ancient building founded in 1500's. With its purchase in 1967 by the ASL it became a nursing home. On the 1° and 2° floor there are bedrooms and services, on the first floor there are: entrance, living room, kitchen, dining room, laundry room and services. On the basement floor there are technical rooms and dressing room/utility room and a room originally used as a cellar.